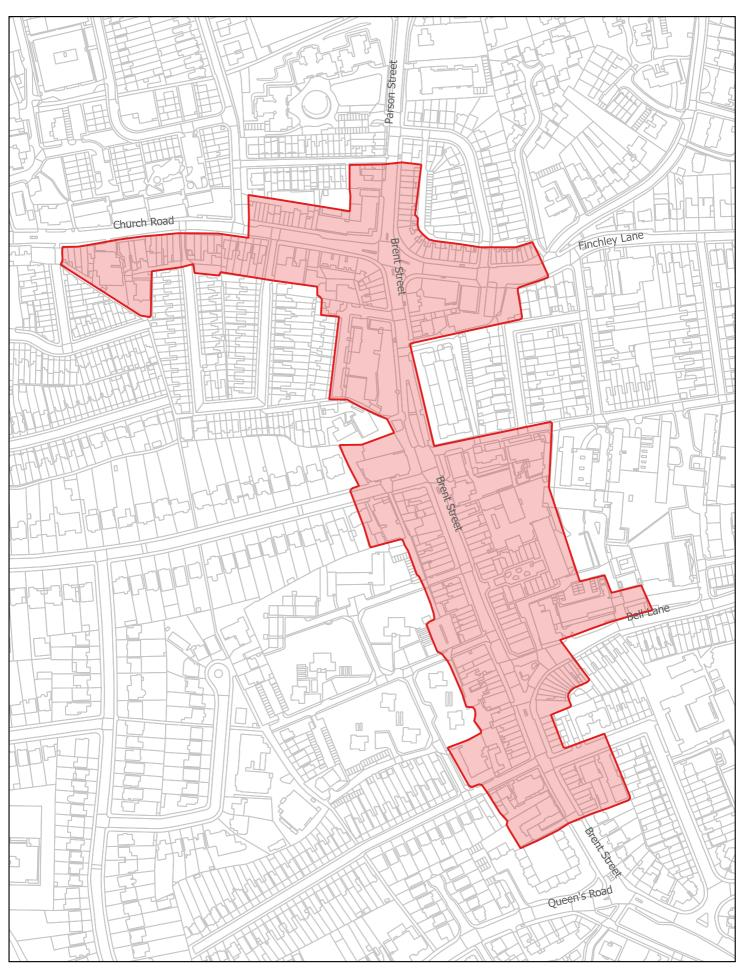
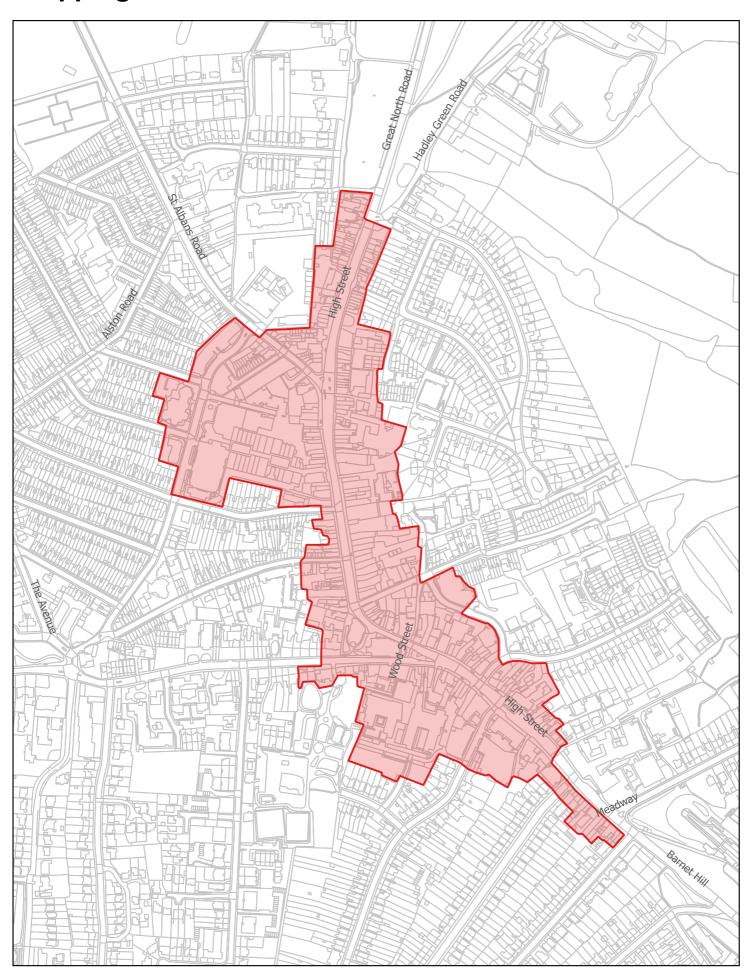
### **Brent Street Town Centre**



Map 1

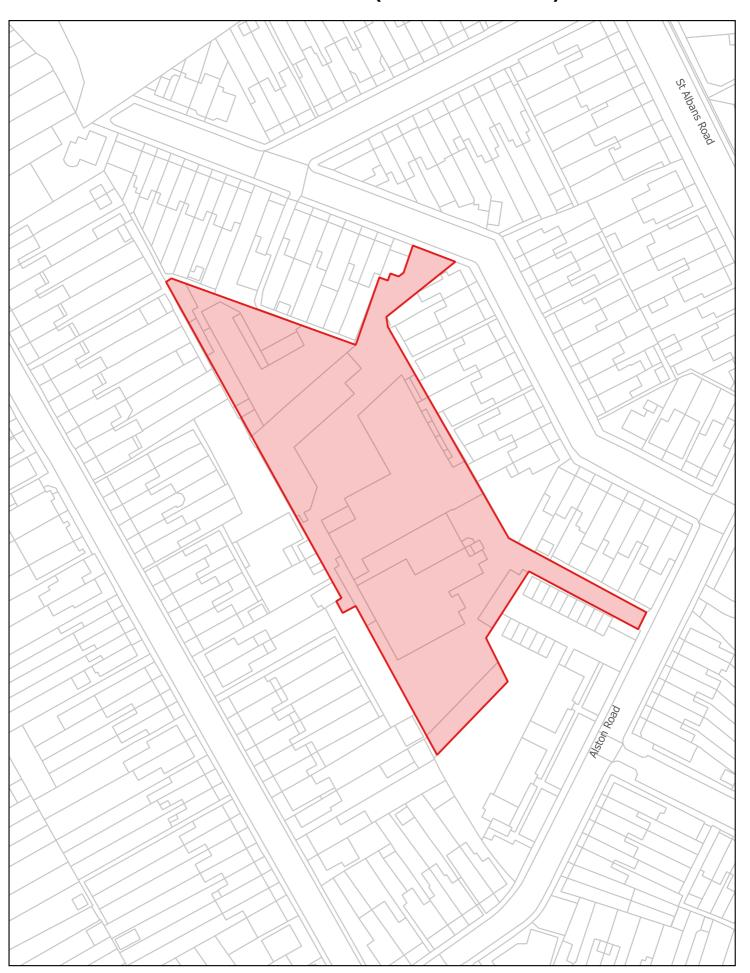
**Brent Street Town Centre** 

# **Chipping Barnet Town Centre**



Map 2
Chipping Barnet Town Centre
Article 4 Direction restricting conversion from Class B1(a) (offices) and Class
London Borough of Barnet
B1(c) (light industrial) to Class C3 (dwellinghouses)

# Falkland Road /Alston Road (Alston Works)



Map 3
Falkland Road /Alston Road (Alston Works)
Article 4 Direction restricting conversion from Class B1(a) (offices), B1(c) (light-ondon Borough of Barnet industrial) and B8 (storage or distribution centre) to Class C3 (dwellinghouses)

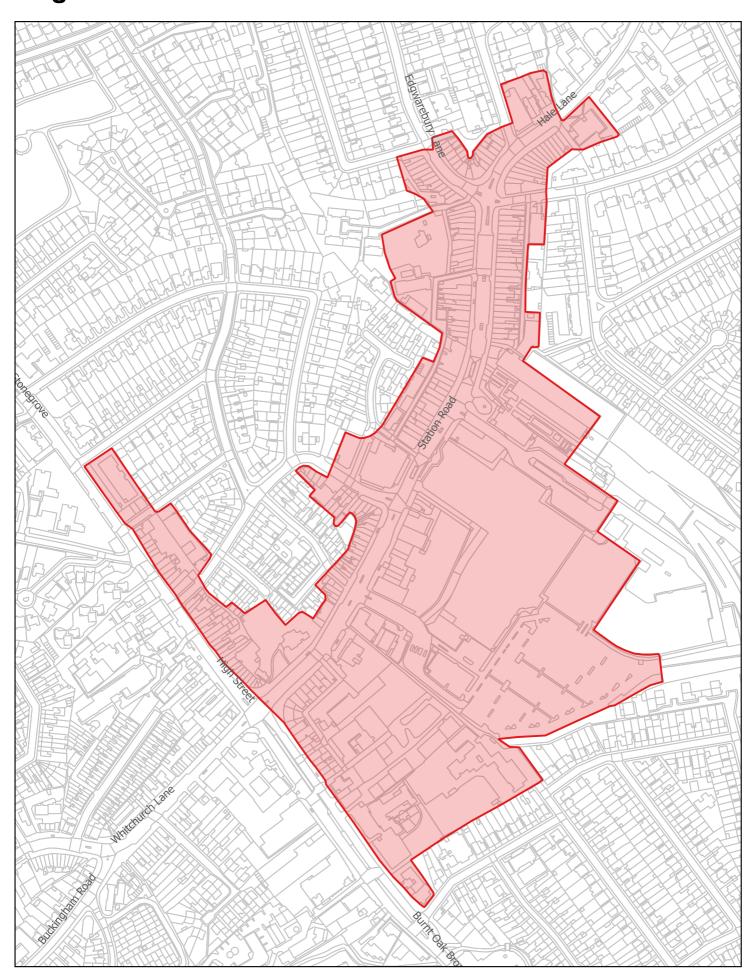
# **Hadley Manor Trading Estate**



Map 4
Hadley Manor Trading Estate
Article 4 Direction restricting conversion from Class B1(a) (offices) and Class B1c
(light industrial) to Class C3 ( dwellinghouses)

London Borough of Barner

# **Edgware Town Centre**

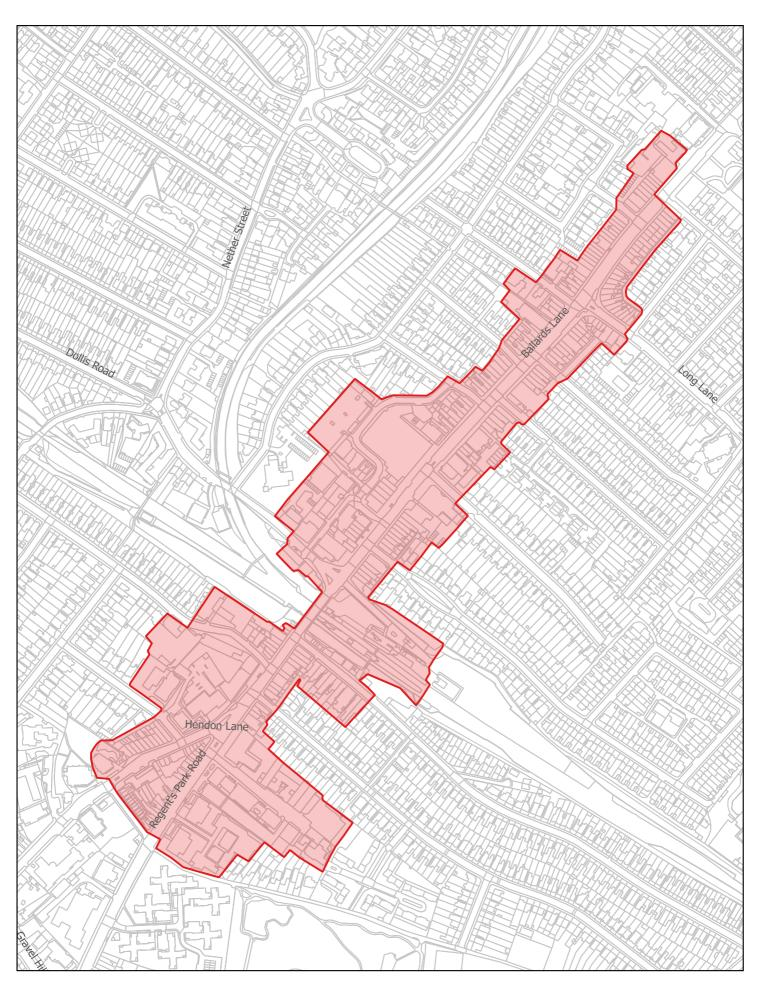


Map 5

Edgware Town Centre

Article 4 Direction restricting conversion from Class B1(a) (offices) and Class London Borough of Barnet B1(c) (light industrial) to Class C3 ( dwellinghouses)

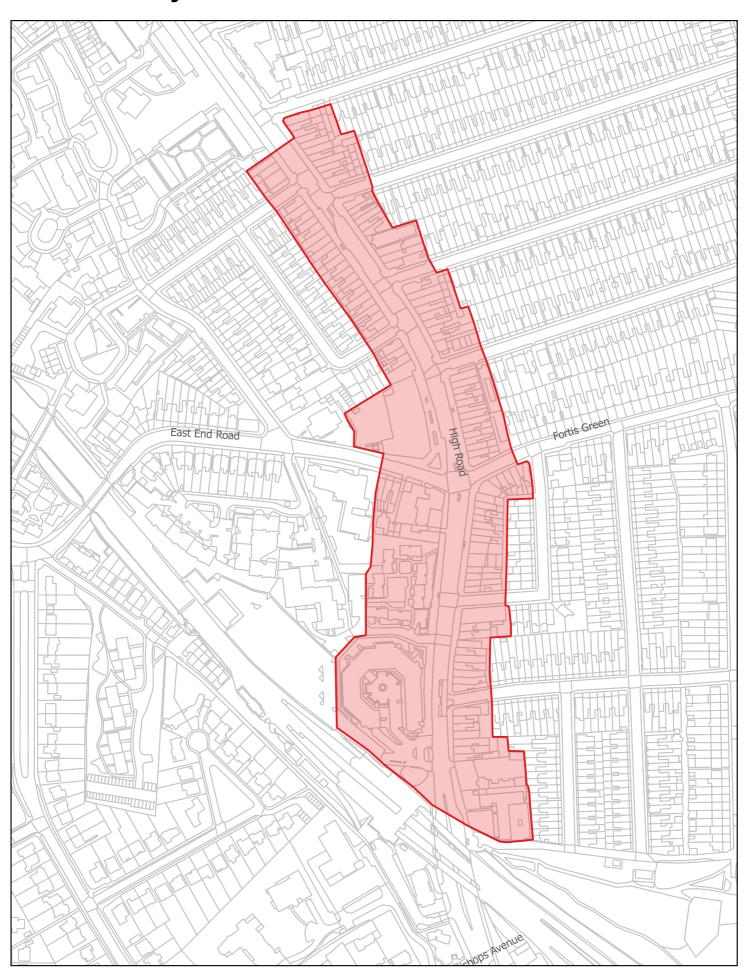
#### Finchley Church End Town Centre and buildings on Popes Drive/Albert Place



Map 6

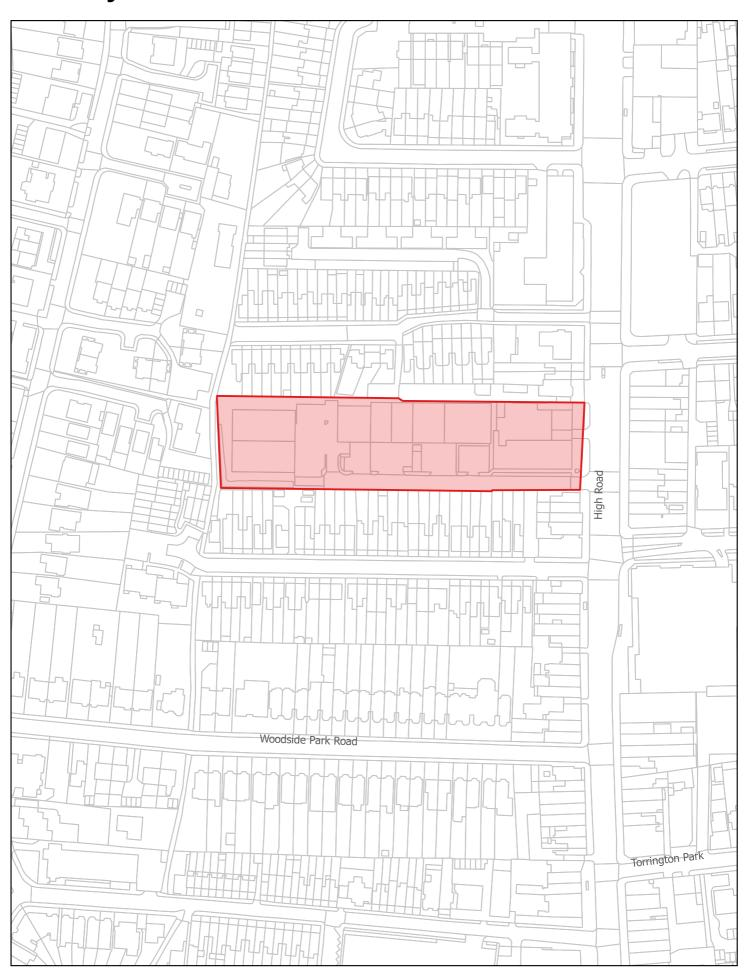
Finchley Church End Town Centre and buildings on Popes Drive/Albert Place Article 4 Direction restricting conversion from Class B1(a) (offices) and Class London Borough of Barnet B1(c) (light industrial) to Class C3 (dwellinghouses)

# **East Finchley Town Centre**



Map 7
East Finchley Town Centre

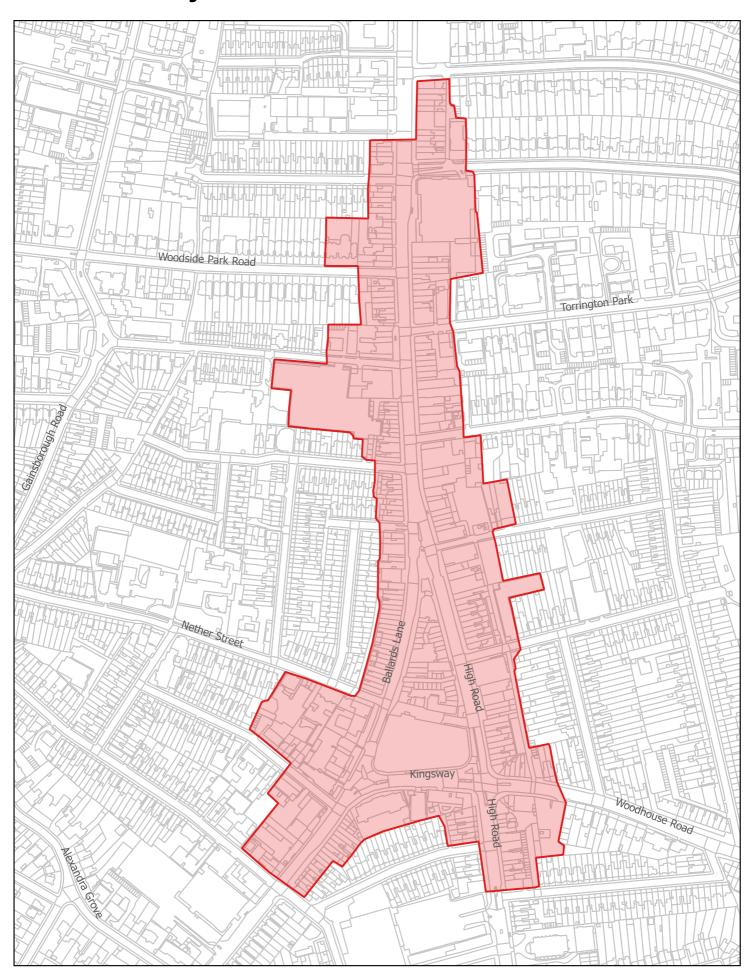
# **Finchley Industrial Centre**



Map 8

Finchley Industrial Centre

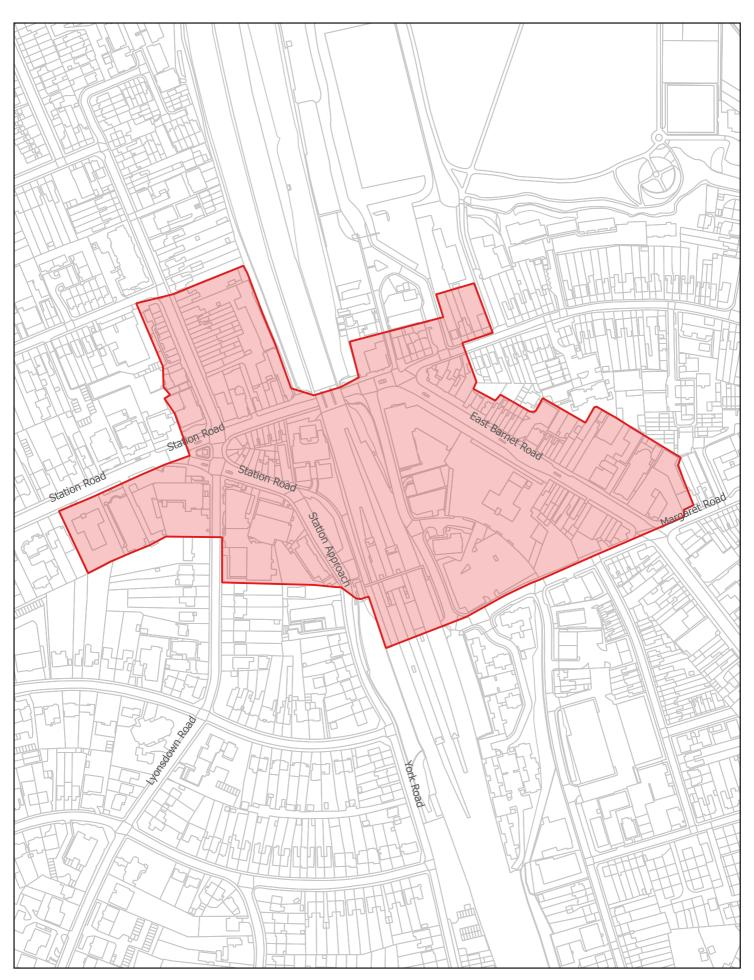
# **North Finchley Town Centre**



Map 9

North Finchley Town Centre

### **New Barnet Town Centre**



Map 10

New Barnet Town Centre

### Redrose Trading Centre/ Lancaster Road Industrial Estate (part)



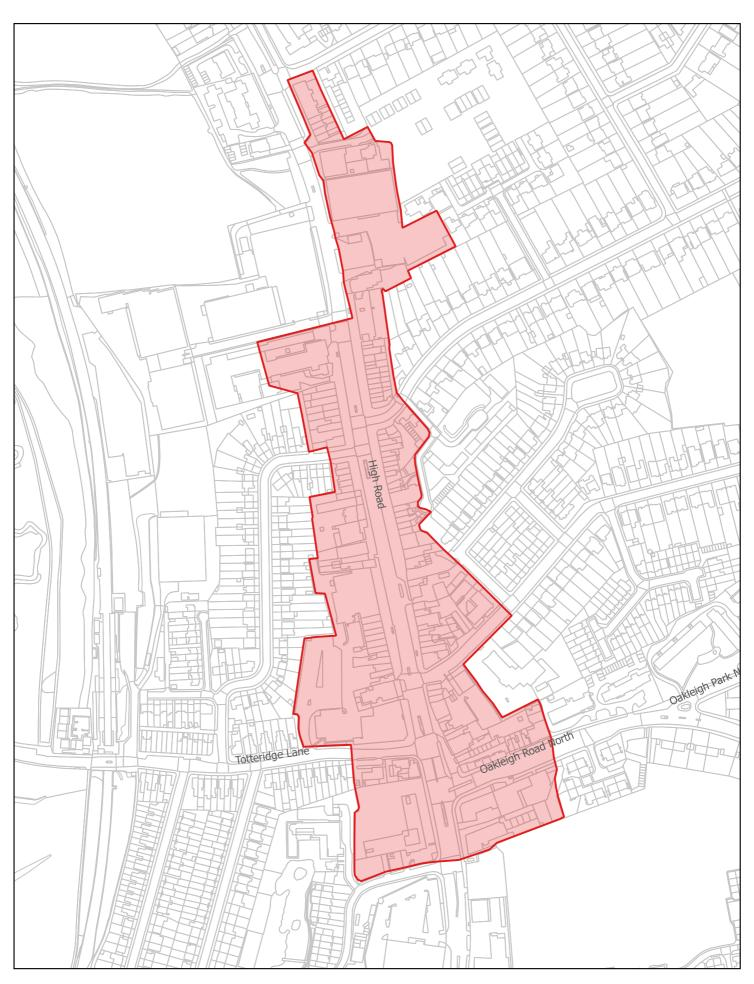
**Map 11** 

Redrose Trading Centre/ Lancaster Road Industrial Estate (part)

Article 4 Direction restricting conversion from Class B1(a) (offices), Class B1(c) (light industrial) and Class B8 (storage or distribution centre) to Class C3 (dwellinghouses)

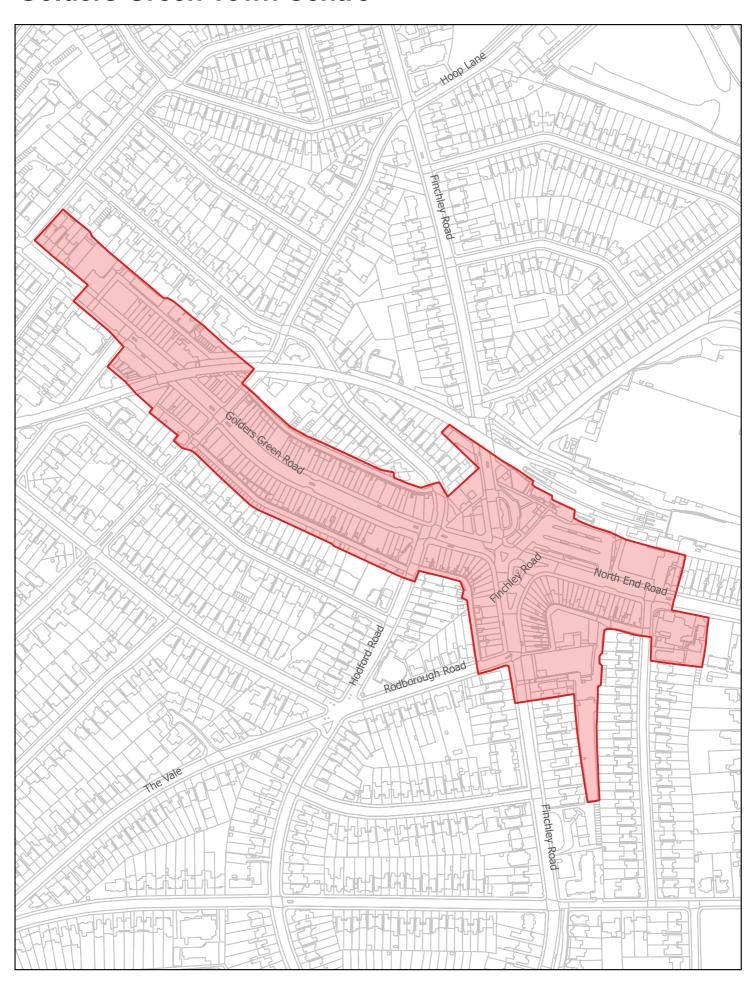
London Borough of Barnet

### **Whetstone Town Centre**



Map 12
Whetstone Town Centre
Article 4 Direction restricting conversion from Class B1(a) (offices) and Class London Borough of Barnet B1(c) (light industrial) to Class C3 ( dwellinghouses)

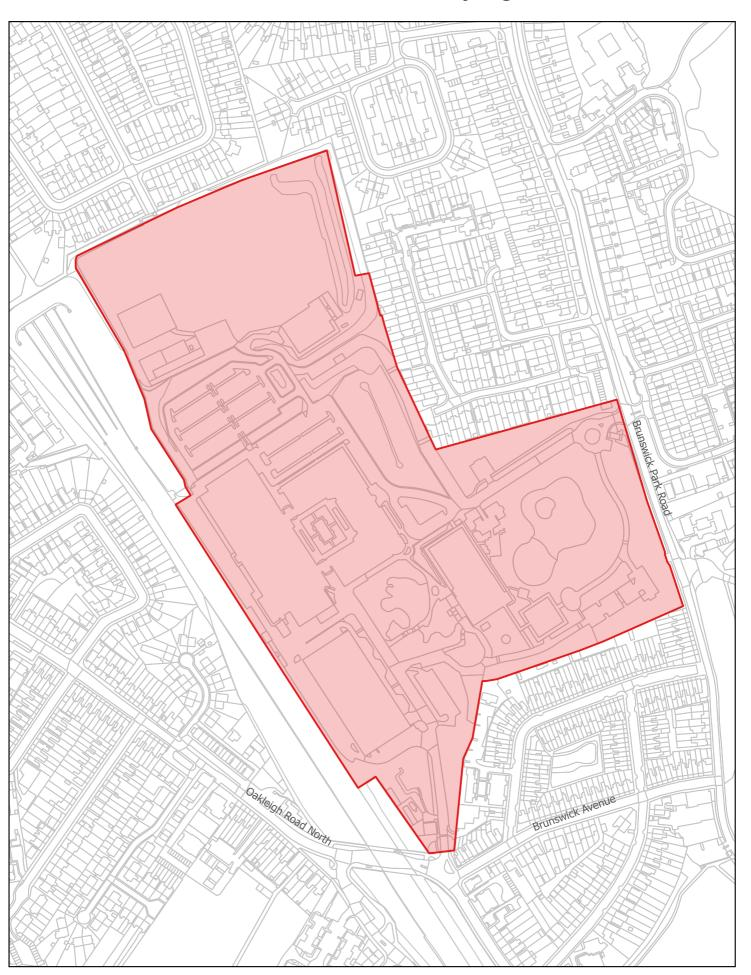
### **Golders Green Town Centre**



**Map 13** 

Golders Green Town Centre

### North London Business Park - Locally Significant Industrial Sites

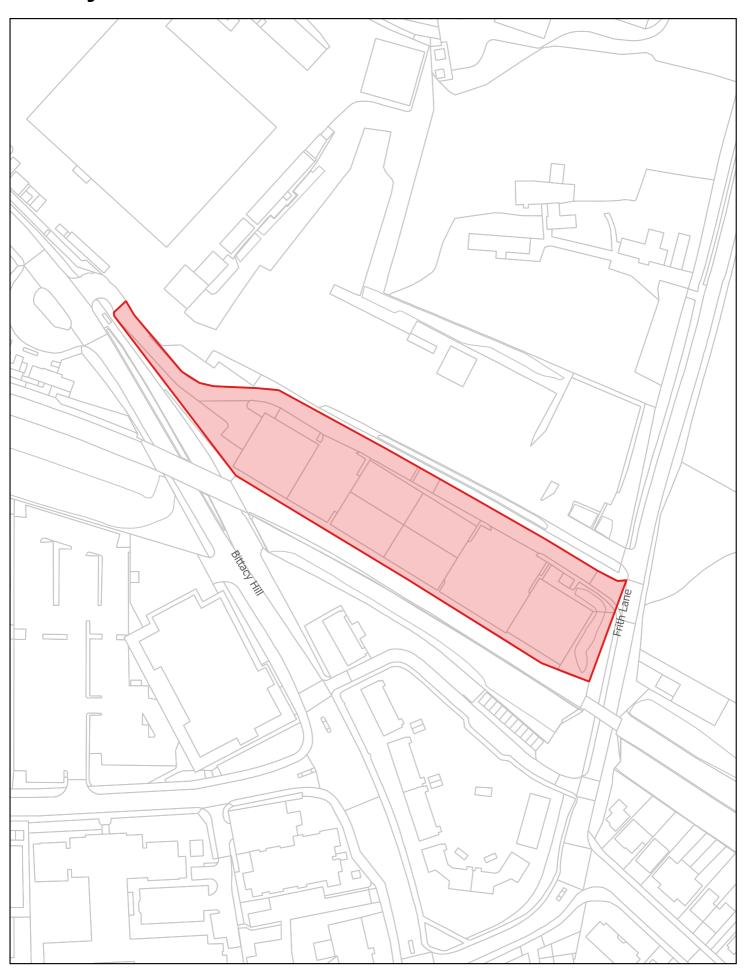


Map 14

North London Business Park

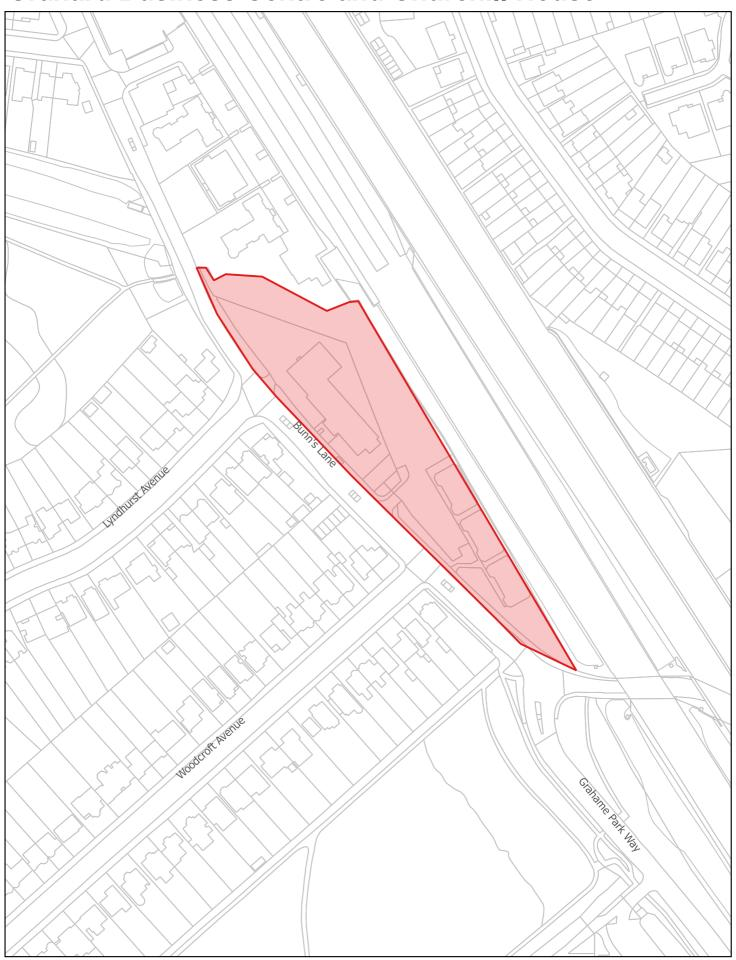
Article 4 Direction restricting conversion from Class B1(a) (offices) and Class London Borough of Barnet B1(c) (light industrial) to Class C3 ( dwellinghouses)

# **Bittacy Hill Business Centre**



Map 15
Bittacy Hill Business Centre
Article 4 Direction restricting conversion from Class B1(a) (offices), Class B1(c) (light industry) and
Class B8 (storage or distribution centre) to Class C3 (dwellinghouses) London Borough of Barnet

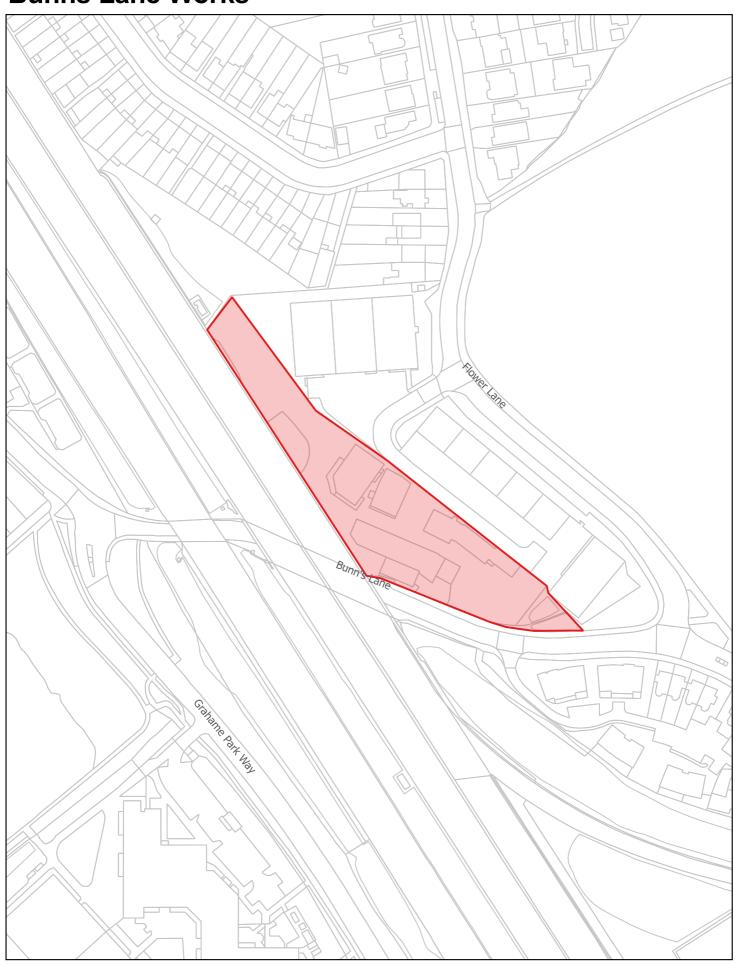
### **Granard Business Centre and Churchill House**



**Map 16** 

Granard Business Centre & Churchill House

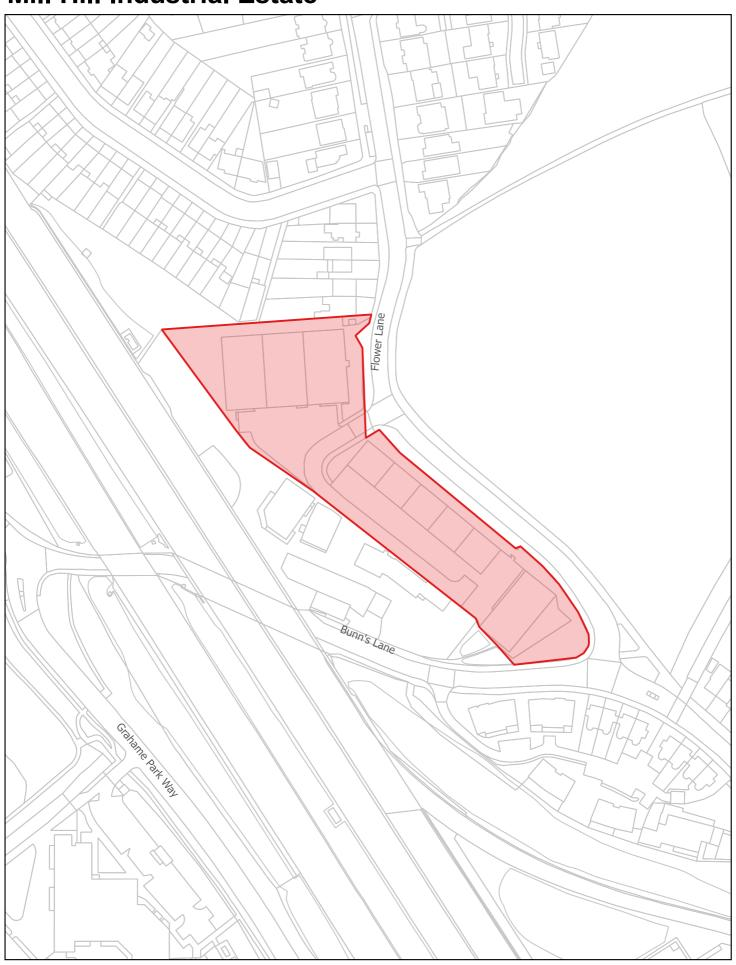
### **Bunns Lane Works**



**Map 17** 

Bunns Lane Works

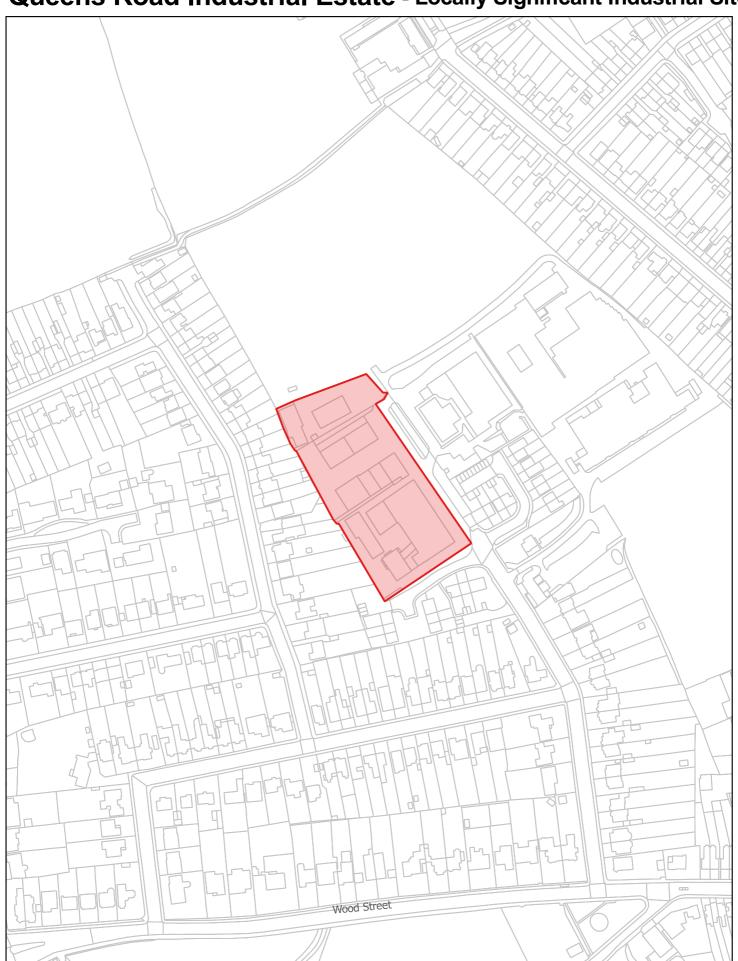
### Mill Hill Industrial Estate



**Map 18** 

Mill Hill Industrial Estate

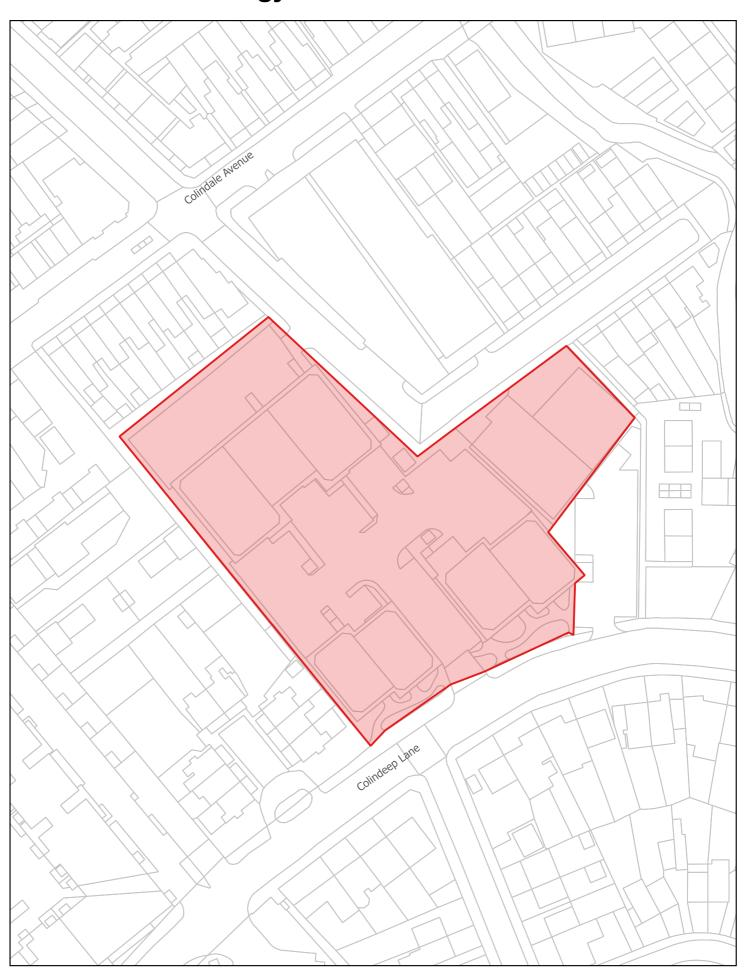
### Queens Road Industrial Estate - Locally Significant Industrial Site



**Map 19** 

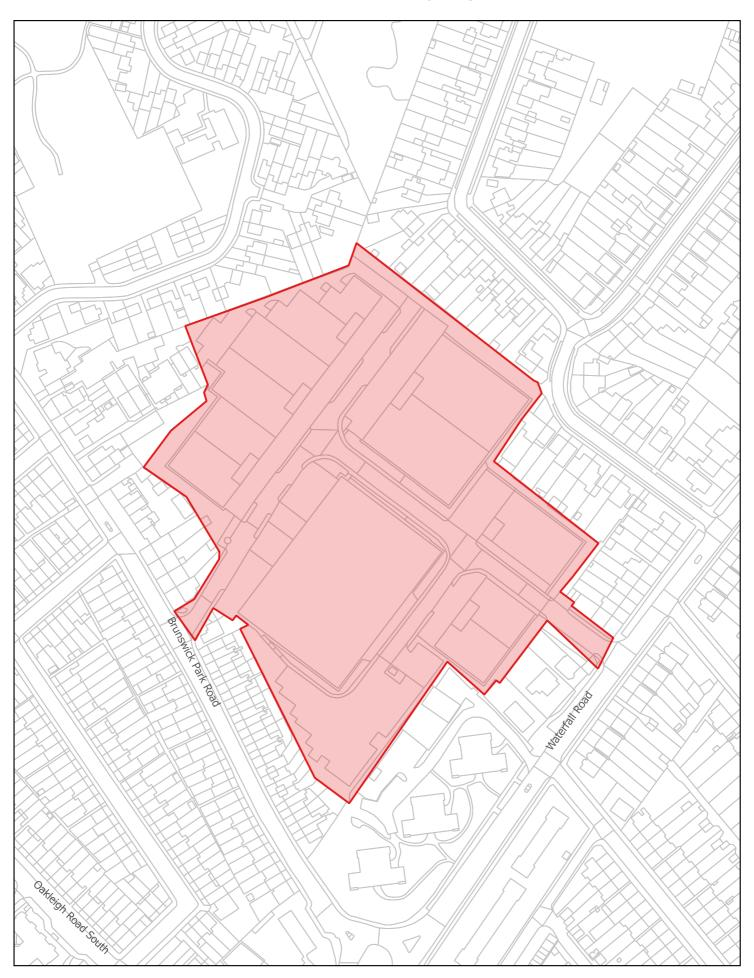
Queens Road Industrial Estate

# Colindale Technology Park & sites off Cecil Road



**Map 20** 

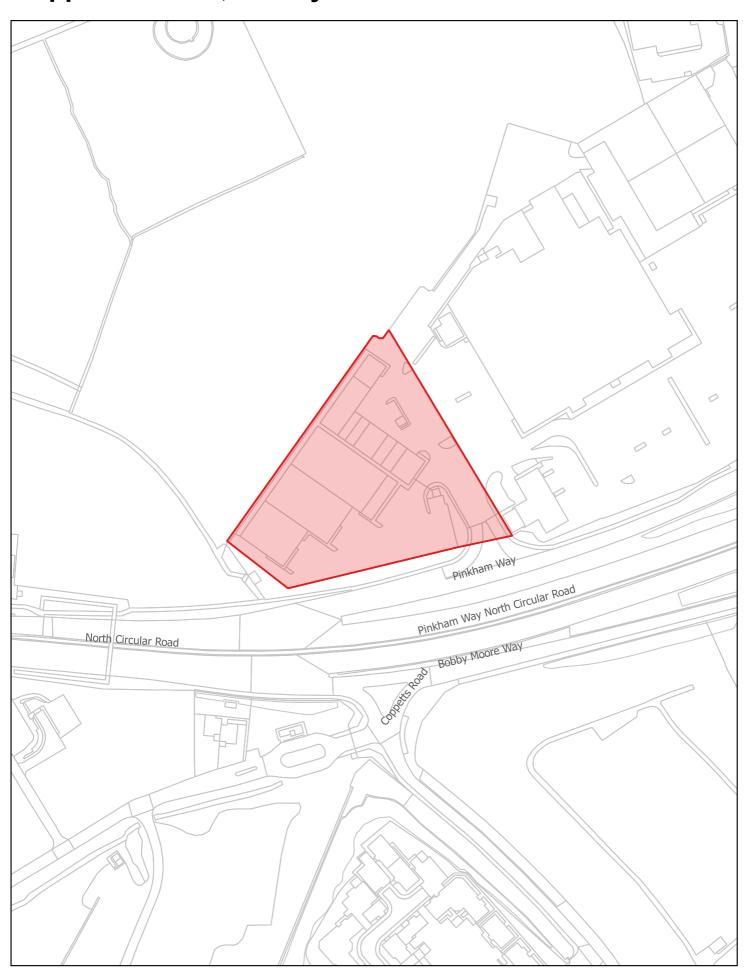
### **Brunswick Business Park** - Locally Significant Industrial Site



**Map 21** 

Brunswick Business Park

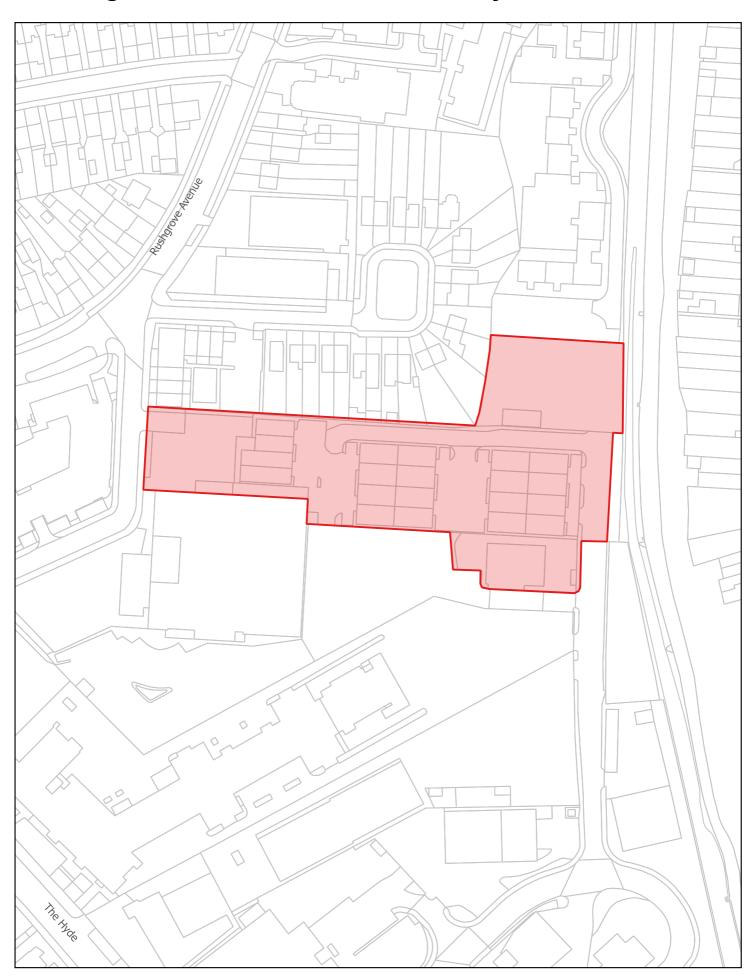
# **Coppetts Centre, Colney Hatch Lane**



**Map 22** 

Coppetts Centre, Colney Hatch Lane

### Connaught Business Centre and site on Hyde Estate Road

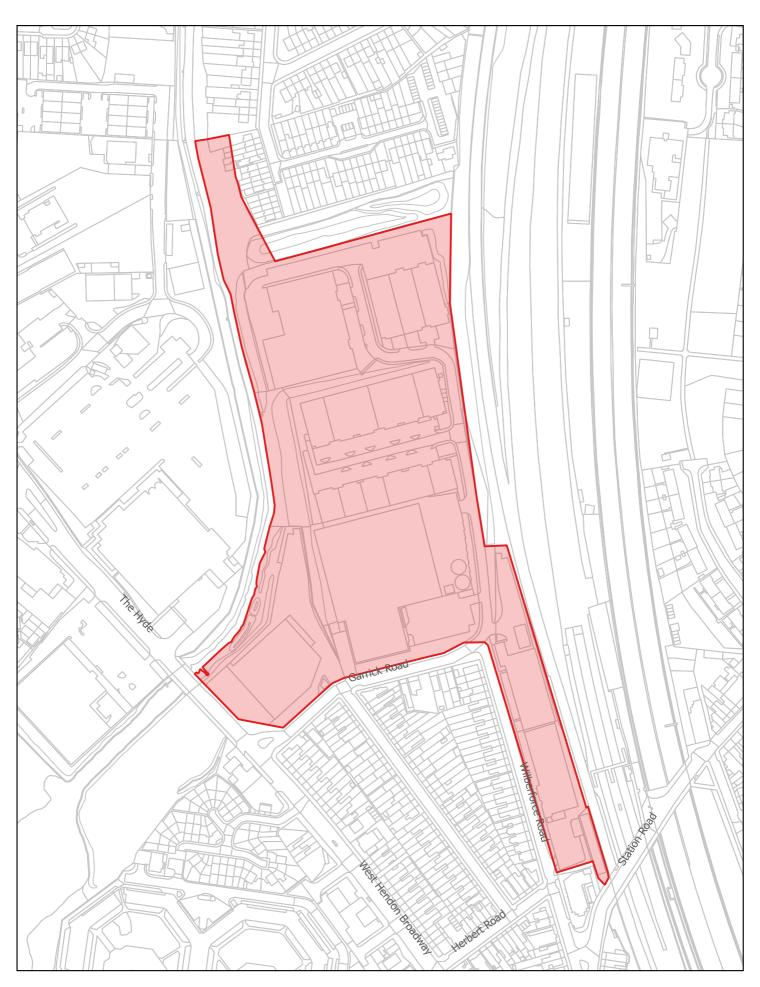


**Map 23** 

Connaught Business Centre and site on Hyde Estate Road
Article 4 Direction restricting conversion from Class B1(a) (offices), Class B1(c) (light industrial) and
Class B8 (storage or distribution centre) to Class C3 (dwellinghouses)

London Borough of Barnet

#### **Garrick Industrial Centre and Wilberforce House**

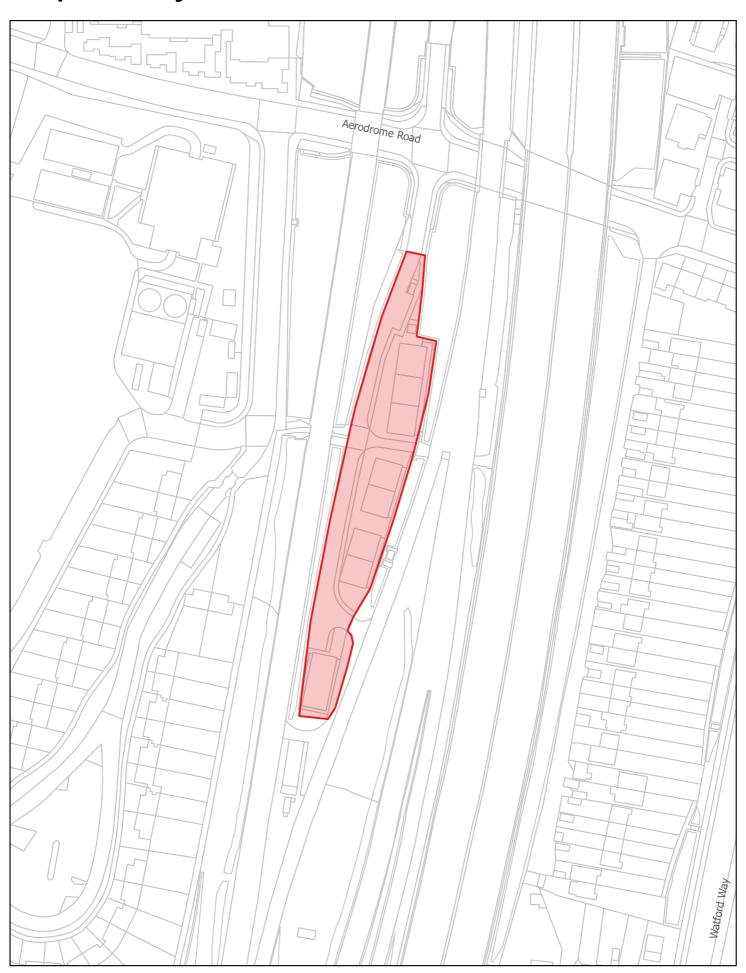


**Map 24** 

Garrick Industrial Centre and Wilberforce House
Article 4 Direction restricting conversion from Class B1(a) (offices), Class B1(c) (light industrial) and
Class B8 (storage or distribution centre) to Class C3 (dwellinghouses)

London Borough of Barnet

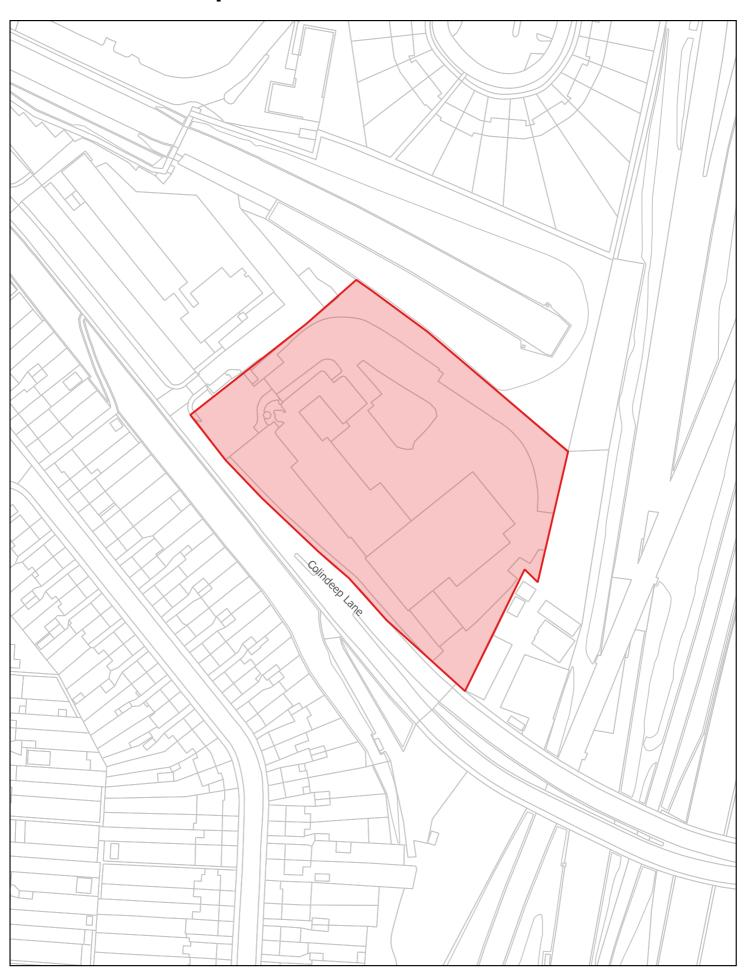
# **Propeller Way**



**Map 25** 

Propeller Way

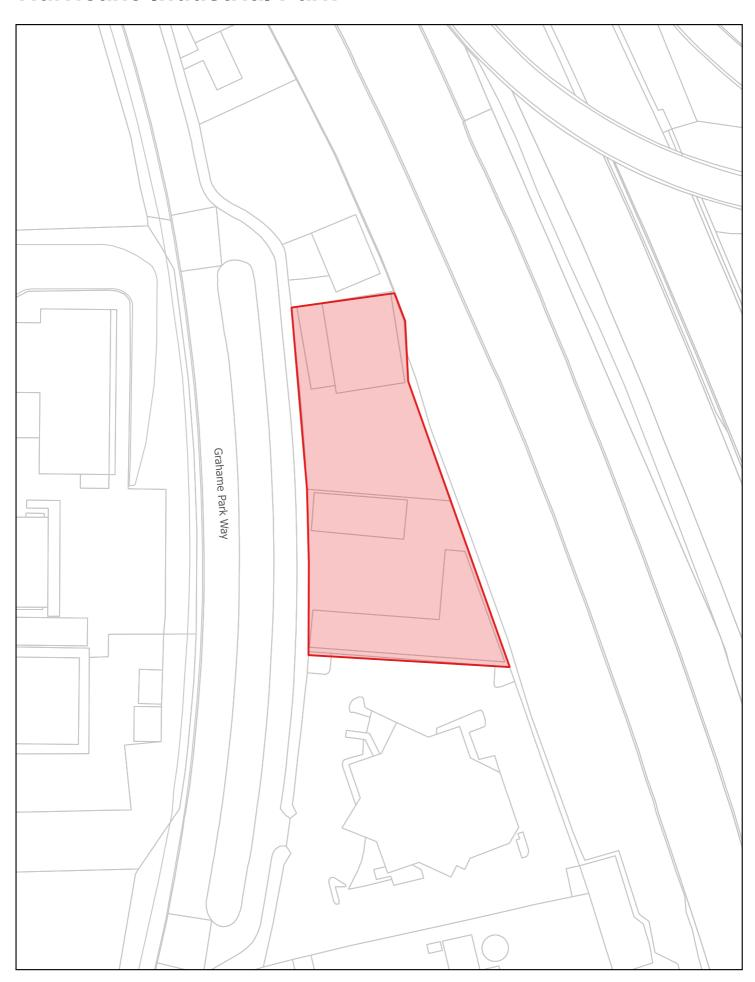
# **30-100 Colindeep Lane**



**Map 26** 

30-100 Colindeep Lane

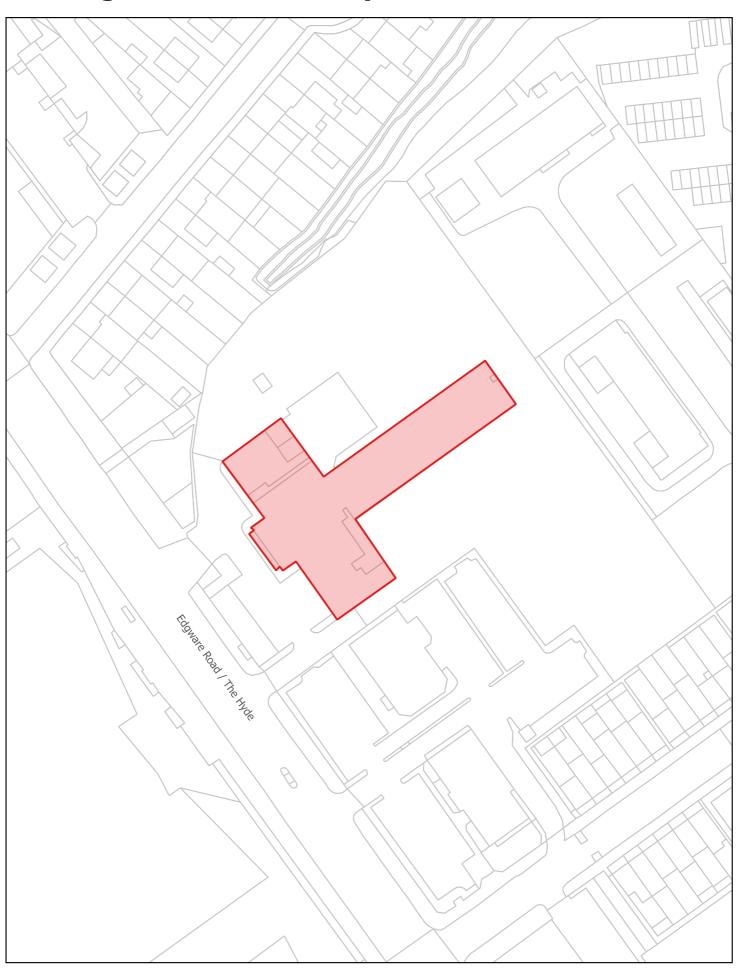
### **Hurricane Industrial Park**



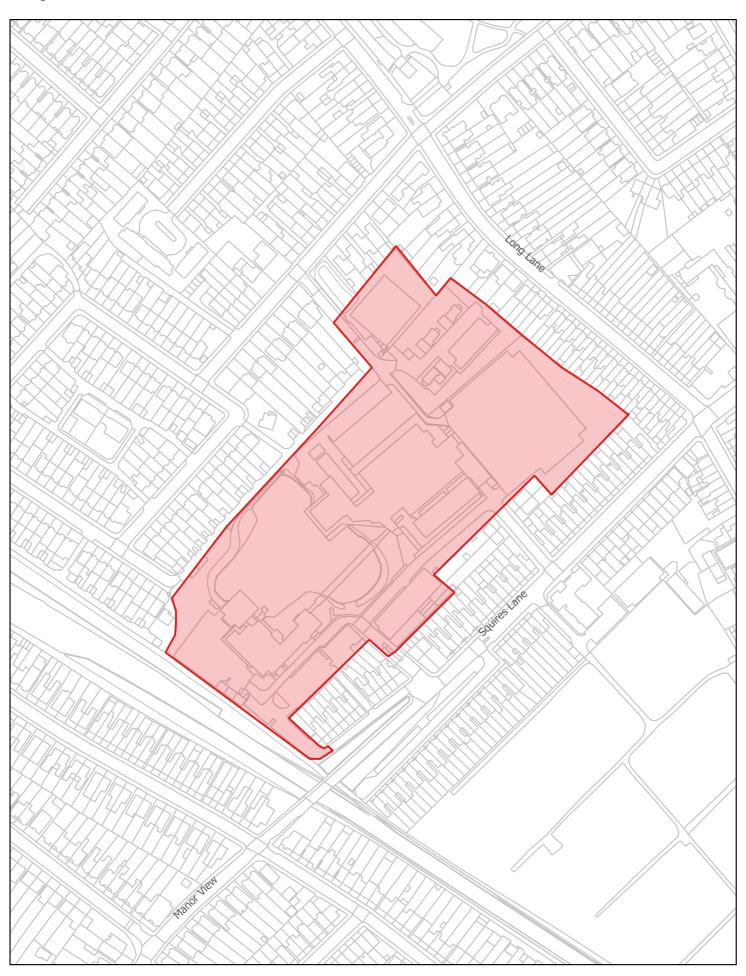
**Map 27** 

Hurricane Industrial Park

# **508 Edgware Road – Utility Warehouse**



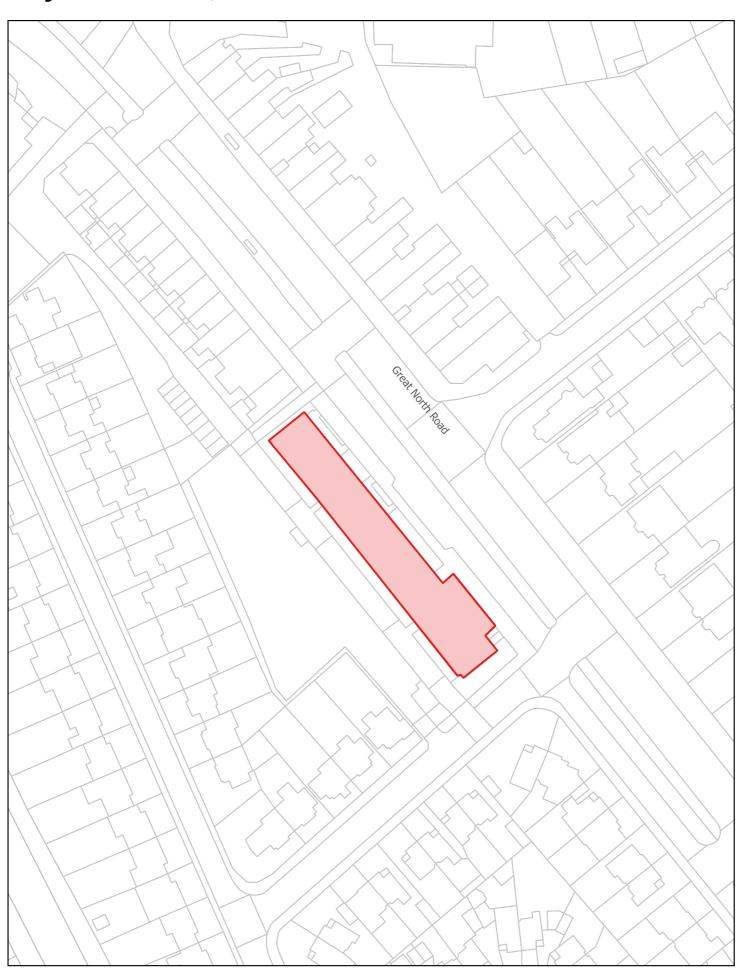
# **Squires Lane - Locally Significant Industrial Site**



**Map 29** 

**Squires Lane** 

# Raydean House, Western Parade



**Map 30** 

Raydean House, Western Parade Article 4 Direction restricting conversion from Class B1(a) (offices) to Class C3 (dwellinghouses)